- WISE ROADS 2022 -

Gravel Road Update

Wednesday, October 12, 2022
WDEA Annual Meeting



Research conducted by the North Dakota Local
Technical Assistance Program (NDLTAP), a Program of
the Upper Great Plains Transportation Institute,
in partnership with the Western Dakota Energy
Association (WDEA) and the North Dakota
Department of Transportation (NDDOT).







EAT PLAINS RTATION INSTITUTE





NDSU UPPER GREAT PLAINS TRANSPORTATION INSTITUTE



FOR SALE Social Distancing Service Dogs *Only 4 left, message me!



Wise Roads

Weather Information System to Effectively Reduce Oilfield Delays and Disruptions'








Problem: Muddy Gravel Roads Can't Carry Loads

When inclement weather strikes, local governments impose weight restrictions on gravel roads that prohibit the movement of oilfield truck traffic until road conditions improve.



How can technology turn this into a Smart

Road?



Wise Roads Project

- ✓ Work with research partners, agriculture, and Industry to maximize benefit
- ✓ Install research-grade weather stations in areas with heavy oilfield traffic
- Make data publicly available through NDAWN, LoadPass and other sites
- Provide training to road managers through LTAP











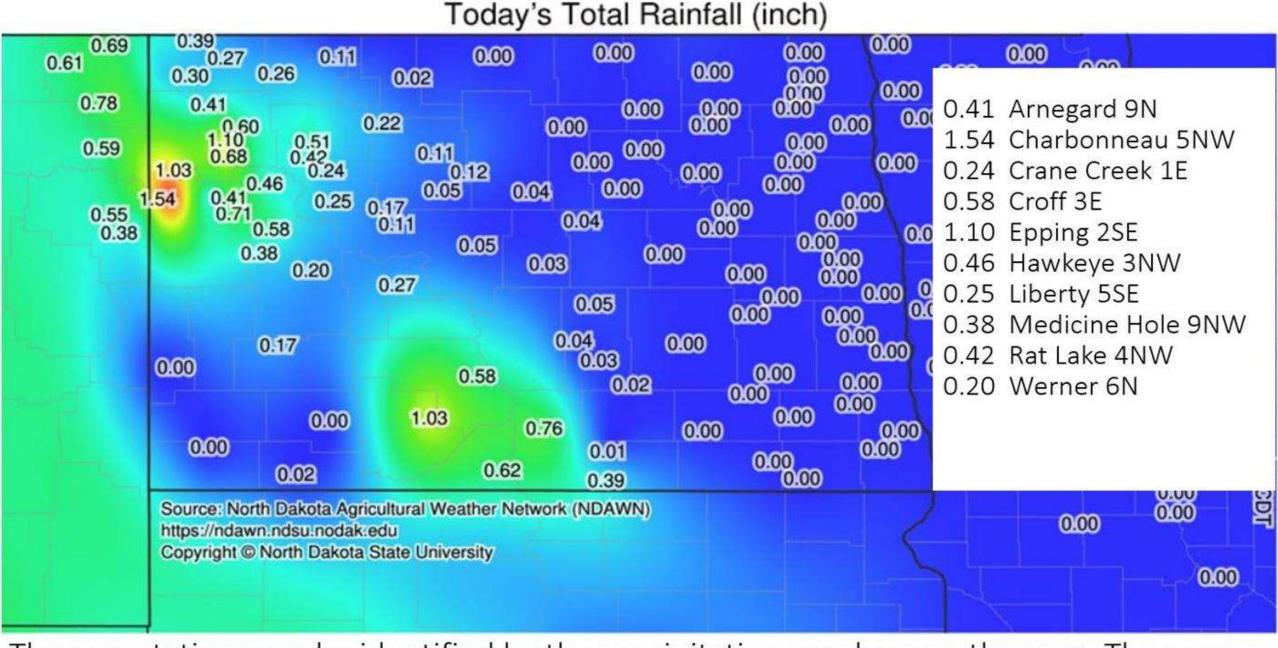








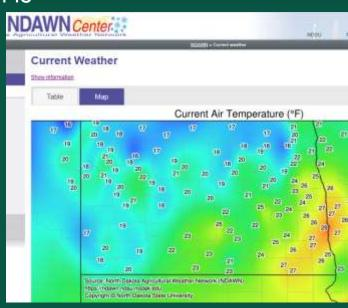




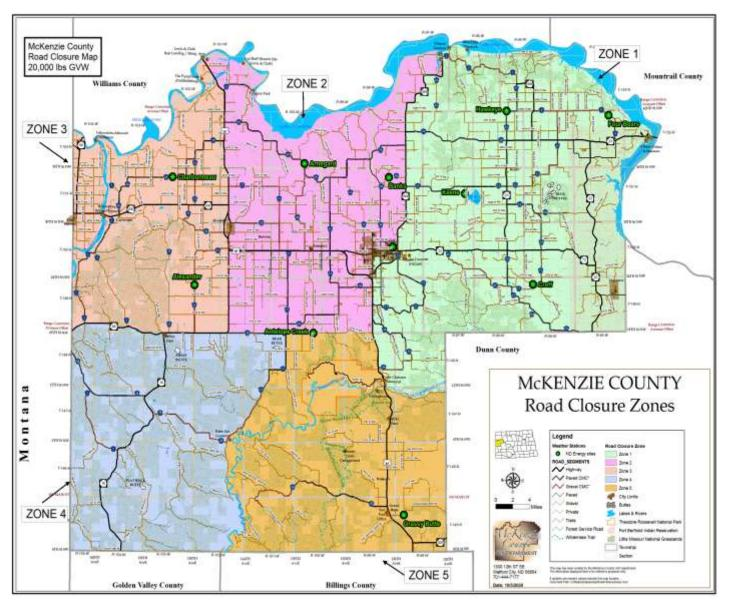
The new stations can be identified by the precipitation numbers on the map. The names are either related to a nearby community or the township in which the station is located.

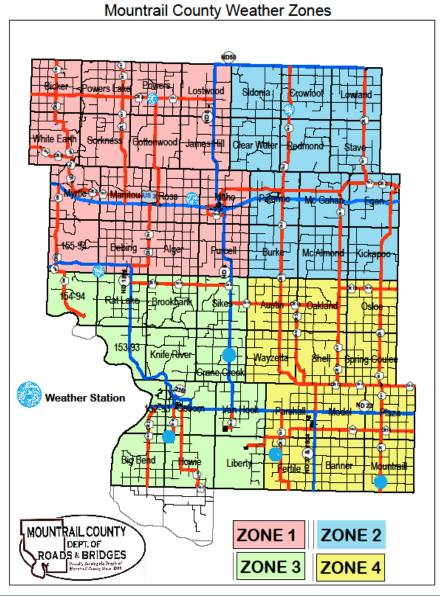
EXPECTATIONS OF THE PROJECT

- County Road Departments can use the weather data to determine the area of impact for weight restrictions
- County Road Departments use weather station locations to create/modify road "zones" for issuing restrictions
- Forecast and weather accessible from:
 - Ndenergy.org and LoadPassPermits.com
 - NDAWN (ndawn.ndsu.nodak.edu)
 - County Websites
 - UGPTI GRIT










History

- Watford City Western Energy Roundtable
- Industrial Commission Funds Wise Road Launch
- 2019 18 weather stations added
- 2020 14 weather stations, 2 road probes added
- 2021 10 weather stations, 2 road probes added
- 2022 6 weather stations, 2 to go.



Roadway Condition Assessments





		WISER	OADS DATA S	HEET			
Station Nam	ne: <u> (2417)</u>	AKE_			D	rte_///8	121
		Ti NW Tea					
Location: La	titude: <u>+8</u> °	N 49" Longitus	de: 102°	41'56 a	ounty:	D WAST RE	1,4
Posted Spee	ed Limit	MPH ADT	hov	r counted		2	
					5-111 (1-11- 1 -11-1		
1	2 25			8	14	11 '	26
		_			- 55		
	1				A	100	1
	· No.		ing Road temp	alasa arasa ar		,,,,,,,,,,,,,,,,,,,,,,,,,,,,,,,,,,,,,,,	
			ng Road tem nt 3 %				
				SANDAR SAND			
Does road n	neet county sta	andard template	?	Nc	F.		
		1_6",;	<u>7</u> .35	",4 <u>5</u> ",5	X", 8 &	, , , , , , , , , , , , , , , , , , ,	
		Gr	avel thickness	sample loca	tion		
2' from Sho	ulder <u>depth</u> w	wheel track_off o	cnterilneo	ff centerline	_wheel trac	k2' sho	ulder
Collect grav	el samples, tak	ke to Braun Inter	tec, Dickinson	, ND Obtain	Gradation, a	nd P.I.;	
Collect subs	soil sample?? S	oil classification					
Float - pour	nds per mile??	measure ()	– very 1	TTEE	ONLY CO	1 canve	LO ET
		*	J -	-CL			
			I – 0-12 i	nches??			
	N:	1	1 – 2 foo		Y.		
	-		1 - 4 foo		-		
			1 - 6 foo	00			
		\$6V336			2333		
		locat	ions of groun	d sensor pro	bes		



UPPER GREAT PLAINS TRANSPORTATION INSTITUTE NORTH DAKOTA LOCAL TECHNICAL ASSISTANCE PROGRAM



WISE ROADS

TOWARD 365



GRAVEL ROADWAY EVALUATION FORM

WEATHER STATION SITE:		2	
Dunn County, Medicine Hole		McKenzie County, Ha	wkey
Mountrial County, Rowels inke	<u>X</u>	Williams County, Eppl	ing gn
WEATHER CONDITIONS:			
Temperature: 24 Sky:	CLENIZ (clear	or cloudy) Wind:	15 Warrection, speed
ROAD CONDITIONS:			
Gravel Layer Rating: Go	×_box	Fair	Poor
Crown Rating: Go	ond <u>X</u>	Fair	Poar
Washboard Rating: Go	ood (nane exist)	Fair_X_	Poar
Rutting Rating: Go	and (na ruts) X	Fair	Poor
Pothole Rating: Go	ood (none)	Fair	Poor
Float Rating: Ex	cessive	Some	None_X
Ditches: Go	ood drainage_X	Fair	Poor
Water in ruts on shoulders: No	one 🔀	Some spots	Long segments
		SOME MIN	
BOARDING - GOO	d Hard 5	erface 13	2" CEMENT BASE
VERY HASO - CLASS !	3 W/Dur 0	PAT KENS AT	

Note: Submit by email to North Dakota LTAP at ndltap@ugpti.org


Questions? Contact Curt Glasoe at curt.glasoe@ndsu.edu or 701 260 0459



RAT LAKE PROBE
INSTALLATION 11- 2021



Vehicle classes









Jonathan Rosencrans - Meteorologist

CE PROGRAM

Mountrail Location Raf Lake 2021





NDSU UPPER GREAT PLAINS
TRANSPORTATION INSTITUTE



WISE ROAD update 10-2022

All 4 subsurface probes are in place, one in each of the big 4 counties, and 48 new stations are now in place with maybe 2 more will get installed yet this fall out of the target of 50 new stations for this Project.

Checking in with the weather patterns for the last year or so, the low temps are as follows;:

Medicine Hole DUNN– below surfacing - 88, 50, 60, never got to 32 at 6' level (34); 2' 2/11 to 4/20 below 32, then steady rise through July; 4' 32 from 2/26-4/28;

Epping Williams low 16- 3/11; high 74 7/18; 72" 6' low only 34 degrees in early May; high moisture maybe difference; 32 at 4' 2/22-4/28

Banks McKenzie -2/11 32 at 6' level till 4/19; Jan 4 32 at 4' level, high 87 7/17; low -1 1/1/22,; froze quicker than the cement treated base in Rat Lake.

Rat Lake Mountrail— high 87 7/19, low -6 1/1/22; at 4' level 32 12/30 to 4/27, 6' 2/15 late April high for summer 55 degrees

This first year of data, we will need 3-5 years minimum to establish some traits to get good information/direction as to when/if the road should be restricted and o which loads.

NDAWN

- To access the Wise Roads website sign in to get up to date weather data.
- wiseroadsnd.com.
- Jonathan Rosencrans is installing 2 more sites one at Manderee and other to be determined. Total of 50.

https://www.google.com/maps/d/viewer?mid=1Rhc51p2wPupmi6uCRl7cx87etENSw6w&ll=&z=10

• <u>48.032402709797914%2C-</u>

Restriction Results 2021

				Start		End		
County	Road	Restriction	Rainfall	Date	Time	Date	Time	
McKenzie	All gravel roads	20,000 GVW		5/8/2021	3:00 PM	5/9/2021	4:00 PM	
Dunn	All gravel roads	12,000 GVW		5/8/2021	3:00 PM	5/9/2021	5:00 PM	
Mountrail	Liberty Twsp roads	20,000 GVW		5/21/2021	9:00 AM	5/22/2021	8:30 AM	
Divide	All gravel roads	12,500 GVW		5/21/2021	Noon	5/23/2021	8:30 AM	
McKenzie	CR 55 from ND 23 to ND 1806	Closed		5/22/2021	1:00 PM	5/24/2021	Noon	
Dunn	28th St SW from Hwy 22 to 98th Ave SW	12,000 GVW		5/22/2021	2:00 PM	5/24/2021	2:30 PM	
Divide	CR 10	12,500 GVW		5/23/2021	8:30 AM	5/27/2021	6:00 PM	
Dunn	All gravel roads	12,000 GVW		5/23/2021	6:00 PM	5/24/2021	8:00 AM	
Billings	All gravel roads	12,000 GVW		5/23/2021	7:30 PM	5/24/2021	8:00 AM	
McKenzie	All gravel roads	20,000 GVW		5/23/2021	10:00 PM	5/24/2021	Noon	
McKenzie	CR 55 from ND 23 to ND 1806	20,000 GVW		5/24/2021	Noon	5/28/2021	Noon	
Divide	All gravel roads	12,500 GVW		5/24/2021	8:00 AM	5/24/2021	2:00 PM	
Williams	All gravel roads and chip seal roads	20,000 GVW		6/11/2021	6:00 AM	6/12/2021	6:00 AM	
Mountrail	All gravel roads	No Over Weight		6/11/2021	6:45 AM	6/14/2021	8:30 AM	
Divide	All gravel roads	12,500 GVW		6/11/2021	7:45 AM	6/12/2021	10:00 AM	
Williams	Strandahl Township roads	No Over Weight		6/11/2021	8:00 AM	6/15/2021	7:30 AM	
Burke	All gravel roads	12,500 GVW		6/11/2021	9:00 AM	6/12/2021	1:00 PM	
Burke McKenzie	93rd St NW between 75th & 76th Ave NW All gravel roads	Closed 20,000 GVW		6/11/2021 6/11/2021	9:20 AM	6/18/2021 6/12/2021	1:00 PM 10:00 AM	* Culvert washed out
WICKETIZIE	All graver roads	20,000 GV W		0/11/2021	***************************************	0/12/2021	10.00 AW	
Williams	70th St NW from 112th to 110th Ave NW (Co 19)	Closed		6/11/2021	12:30 PM	6/14/2021	3:15 PM	* Power lines over the road
B.4-1/	ATAL CANNA habitana IIC OF and AAO T Area NINA	Reduced Consider		C /4.4 /2024	2.00 844	C /4 C /2024	11.00 444	* Soft and washed out road
McKenzie	45th St NW between US 85 and 148 T Ave NW	Reduced Speeds		6/11/2021	2:00 PM	6/16/2021	11:00 AM	shoulders
McKenzie	36th St NW between 159th & 158th Ave NW	Closed		6/11/2021	4:00 PM	6/21/2021	4:00 PM	* Culvert washed out
								* Downed trees across
Mountrail	69th Street between 93rd Ave and 94th Ave	Closed		6/11/2021	4:30 PM	6/14/2021	10:30 AM	roadway
Mountrail	CR4 (74th St) at CR7 (91st Ave) to CR5 (87th Ave)	12,000 GVW		6/11/2021	5:30 PM			
Mountrail	96th Ave between ND1804 and 51st Street	6 Ton/axle - 80,000 max		6/14/2021	8:30 AM			
Mountrail	CR19 between ND23 and 36th Street	8 Ton/axle - 80,000 max		6/14/2021	8:30 AM			
Mountrail	99th Ave from US 2 to S to 60th St	20,000 GVW		6/28/2021	2:00 PM	6/29/2021	4:30 PM	* Culvert collapsed
Mountrail	CR4 (74TH Street) from CR7 (91st Ave) East to CR5 (87th Ave)	12,000 GVW		7/9/2021	9:30 AM	7/12/2021	10:30 AM	

Partial Restriction Results 2022

County	Road	Restriction	Rainfall	Date	Time	Date	Time	
	Brooklyn Twp - 117th Ave NW from 57th St NW to 60th St NW							
Williams	Stocking Translation for State to State the	Closed		3/15/2022	2:00 PM			* Road Repair
Mountrail	All gravel roads	No Over Weight		3/18/2022	8:00 AM	3/20/2022	12:00 PM	
Williams	Rainbow Township - 125th Ave NW	Closed		4/21/2022	7:20 AM	5/2/2022	4:00 PM	* Bridge Repair
Dunn	All gravel roads	12,000 GVW		4/23/2022	6:00 AM	4/25/2022	1:00 PM	
Billings	All gravel roads	12,000 GVW		4/23/2022	6:00 AM	4/25/2022	3:00 PM	
Mountrail Divide	All gravel roads All gravel roads	No Over Weight 12,500 GVW		4/23/2022 4/24/2022	8:00 AM 9:00 AM	4/26/2022 5/2/2022	12:00 PM 10:00 AM	
Burke	All gravel roads All gravel roads	12,500 GVW		4/24/2022	1:00 PM	4/30/2022	4:00 PM	
Burke	All gravel roads	12,500 GVW		4/25/2022	1:00 PW	4/30/2022	4:00 PIVI	
McKenzie	All gravel roads	20,000 GVW		4/26/2022	1:30 PM	4/27/2022	10:30 AM	Restricted from 1:30 pm to Midnight every day
								Restricted from 10:30 am
McKenzie	All gravel roads	20,000 GVW		4/27/2022	10:30 AM	4/29/2022	9:00 AM	to Midnight every day
Williams	All gravel roads	20,000 GVW		4/27/2022	1:00 PM	5/2/2022	6:00 AM	
Williams	Rainbow Township - 125th Ave NW	Closed		5/9/2022	10:30 AM			* Bridge Repair
Divide	All gravel roads	12,500 GVW		5/9/2022	5:00 PM	5/10/2022	5:00 PM	
Burke	All gravel roads	12,000 GVW		5/9/2022	6:00 PM	5/10/2022	5:00 PM	
Williams	All gravel roads	No Over Weight		5/11/2022	12:00 PM	5/11/2022	2:00 PM	
McKenzie	All gravel roads	20,000 GVW		5/11/2022	9:00 AM	5/12/2022	6:00 PM	
Mountrail	All gravel roads	No Over Weight		5/11/2022	8:00 AM	5/15/2022	8:00 AM	* 6 ton/axle 80,000 # max
Billings	All gravel roads	12,000 GVW		5/11/2022	9:00 AM	5/11/2022	5:30 PM	
Dunn	All gravel roads in Zone 1 and 2	12,000 GVW		5/11/2022	10:00 AM	5/11/2022	5:00 PM	
Burke	All gravel roads	12,00 GVW		5/11/2022	11:00 AM	5/15/2022	9:00 AM	
Williams	Champion Township - All gravel roads	20,000 GVW		5/11/2022	12:15 PM	5/17/2022	7:00 AM	
Williams	Brooklyn Township - All gravel roads	20,000 GVW		5/11/2022	1:00 PM	5/17/2022	7:00 AM	
Divide	All gravel roads	12,500 GVW		5/11/2022	4:00 PM	5/15/2022	9:00 AM 5:00 PM	
Williams	All gravel roads	6 Ton/axle - 80,000 max		5/11/2022	2:00 PM	5/11/2022		
Williams Williams	All gravel roads	20,000 GVW 6 Ton/axle - 80,000 max		5/11/2022	5:00 PM 12:00 PM	5/12/2022	12:00 PM 4:00 PM	
Williams	All gravel roads All gravel roads	6 Ton/axie - 80,000 max 20,000 GVW		5/12/2022 5/12/2022	12:00 PM 4:00 PM	5/12/2022 5/14/2022	4:00 PM 12:00 PM	
Williams Billings	All gravel roads All gravel roads	20,000 GVW 20,000 GVW		5/12/2022	4:00 PM	5/14/2022	12:00 PM 8:00 AM	
McKenzie	All gravel roads All gravel roads	20,000 GVW 20,000 GVW		5/12/2022	6:00 PM	5/14/2022	12:00 PM	
Dunn	All gravel roads All gravel roads -Zone 1	12,000 GVW		5/12/2022	6:00 PM	5/14/2022	6:00 AM	
Stark	All gravel roads	12,000 GVW		5/12/2022	6:00 PM	5/14/2022	9:00 AM	
Dunn	All gravel roads - Zone 2-4	12,000 GVW		5/12/2022	7:00 PM	5/14/2022	4:30 PM	
Duilli	IN BOTH 1000 FORE T	12,000 GV W		3/ 12/ 2022	7.00 i IVI	JJ 14/ 2022	7.50 FIVI	

Gravel Roadway Properties

plus

Rainfall Event Data

Equates to refined roadway condition data:

TOWARD 365 Prediction Model



WISE ROADS 2022

Weather Information System to Effectively Assess Rain Influenced Gravel Road Conditions







Project is funded and supported by: NDAWN, WDEA/LoadPass, UGPTI/NDLTAP and a grant from the Oil and Gas Research Council

ANY QUESTIONS ? ? ?





THANK YOU